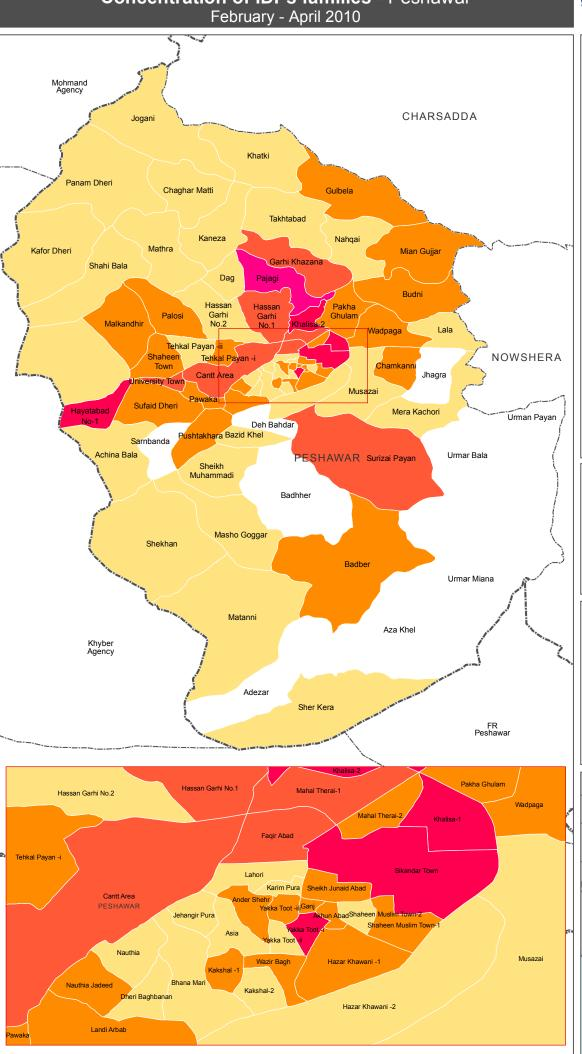

## Concentration of IDPs families - Peshawar February - April 2010








This map illustrates the concentration of IDPs in affected areas of District Peshawar at Union Council level. The calculations are based on the data queried from WFPs food distribution database and provided by Commissionerate Afghan Refugees for IDPs in camps as of April 2010.

This map is made only for information purpose and to have an overall picture. OCHA is currently working with humanitarian partners to fine-tune the figures.

**Data source:**WFP beneficiary families (Provincial Office, Peshawar), CAR, UNOCHA



Disclaimers:
The designations employed and the presentation or anaetial on this map do not imply the expression of any opinion whatsoever on the part of the Secretariat of the United Nations concerning the legal status of any country, territory, city or area or of its authorities, or concerning the delimitation of its frontiers or boundaries.

