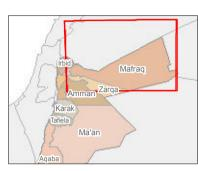
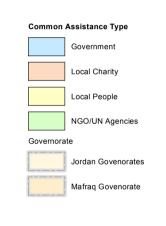


Jordan - Mafraq Governorate

Predominant Assistance Sources to Syrians in Jordan by BSU







Data Sources: Basic Service Units data: REACH Key Informant/Household Survey Administrative divisions, roads and city names data: OSM Projection: WGS 1984 UTM Zone 37N

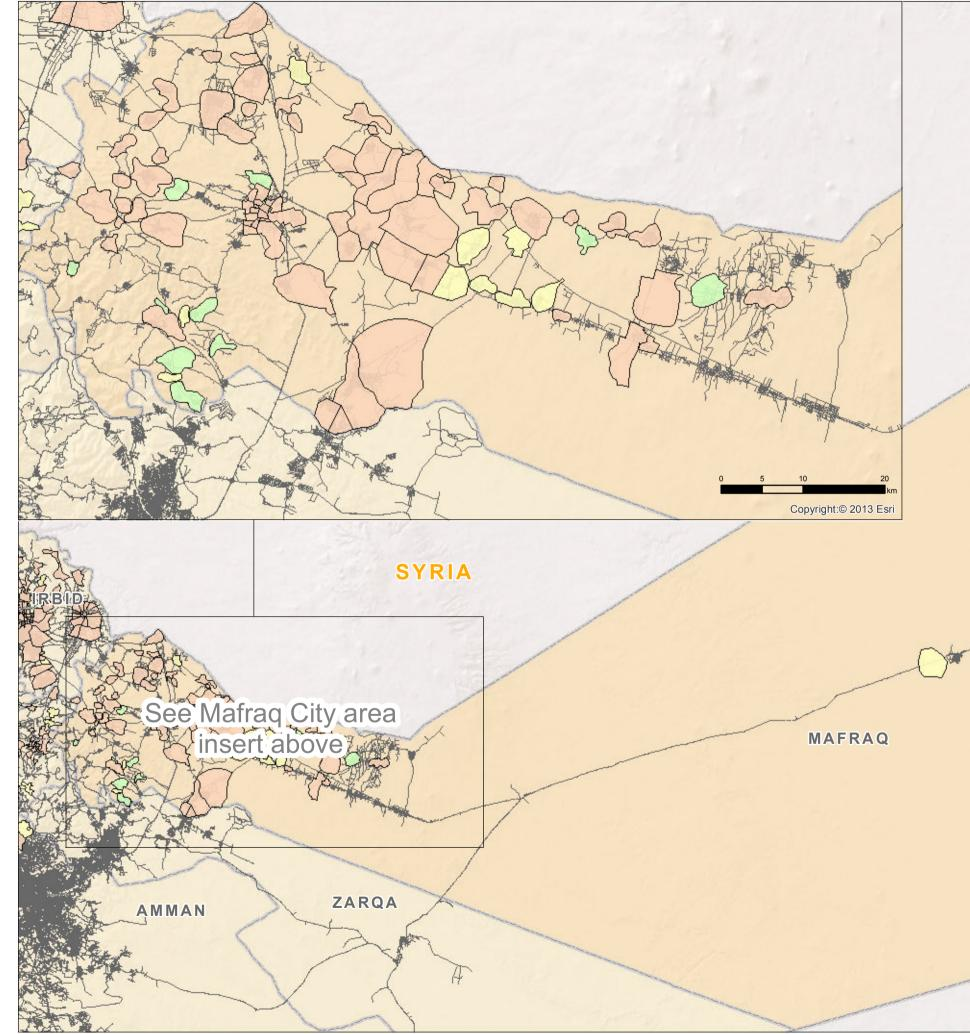
File: JOR_Mafraq_Assisstance_A3_10APR2013V2

Contact: reach.mapping@impact-initiatives.org

The information presented cannot be guaranteed as an exhaustive picture of the situation as it is not based on a census of the refugee population. The predominant types displayed here should be interpreted with caution as their interpretation largely depends on an unknown population size at the "Basic Service Unit" level. The present map reflects a snapshot at a given time and as perceived by the refugee community. Thus, the data from this assessment can be used to discover characteristic patterns but is not legally valid for case based deci



An Initiative of ACTED, IMPACT Initiatives and UNOSAT



For humanitarian relief purpose only Draft/work in progress

Production date: 31/07/2013

