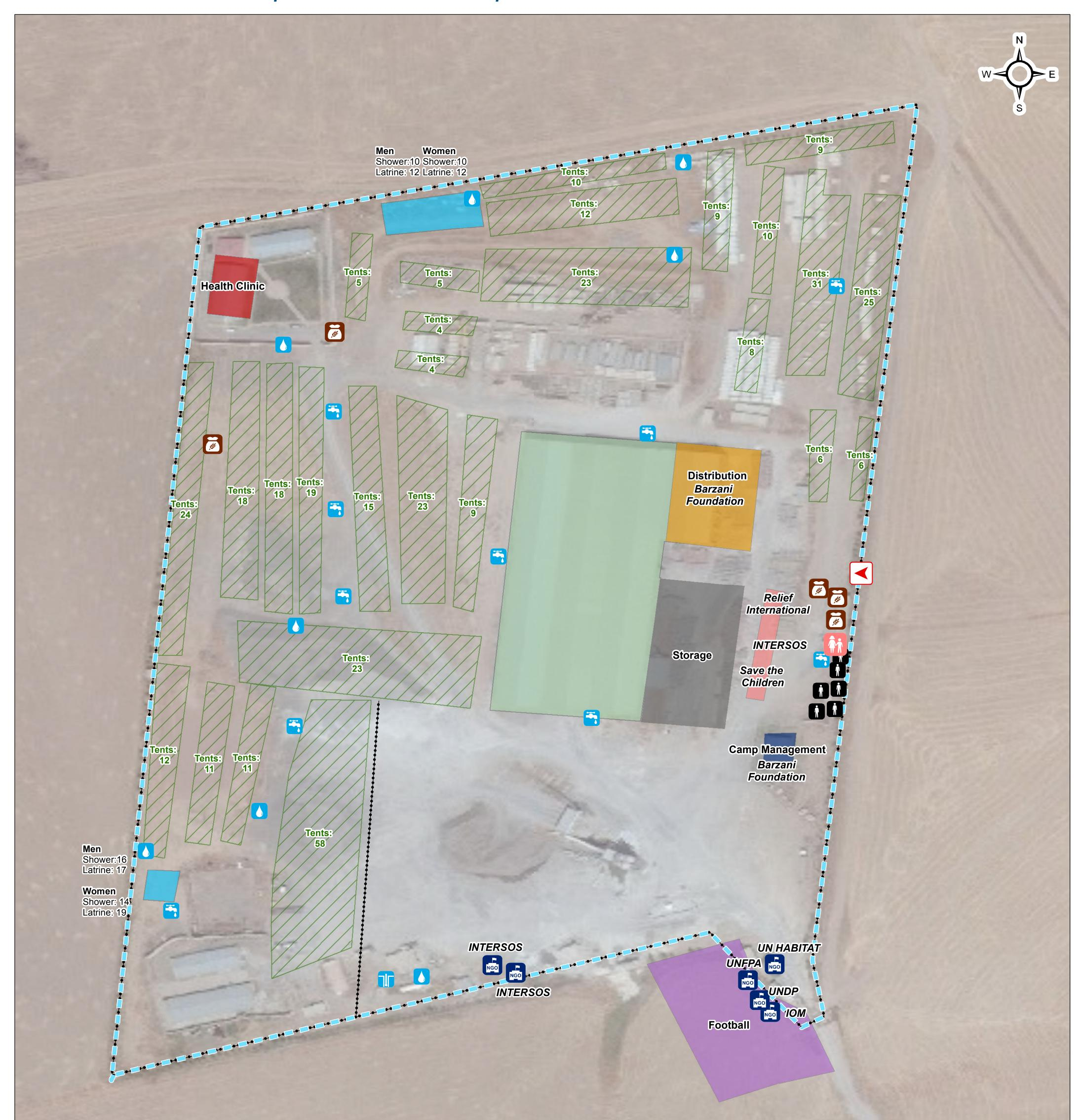
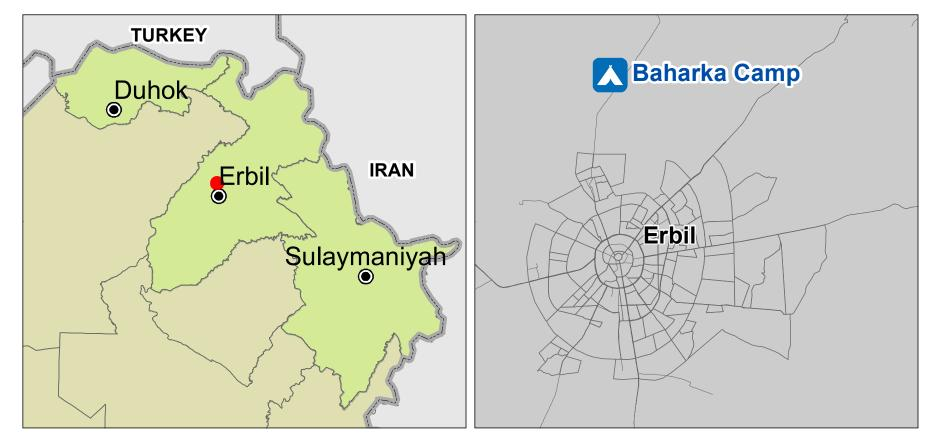
## IRAQ - Erbil Governorate - Baharka Camp

 Image: Constitution Continuation
 Camp Infrastructure: Updated 17 November 2014

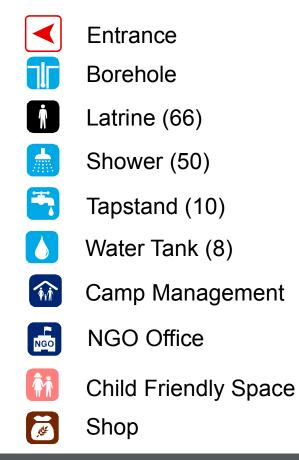
For Humanitarian Purposes Only Production date : 20 November 2014











## Data sources:

Camp data - REACH assessment - 16/11/2014

Imagery: ESRI

Coordinate System: WGS 1984 UTM Zone 38N

File: IRQ\_IDP\_BaharkaCamp\_20Nov2014

Contact: reach.mapping@impact-initiatives.org

Note: Data, designations and boundaries contained on this map are not warranted to error-free and do not imply acceptance by the REACH partners, associated, donors mentioned on this map.

