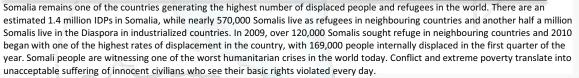
# Somalia - Internal & External Displacement in 2010

## As of 25th March 2010



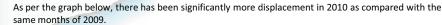
Garbahaare

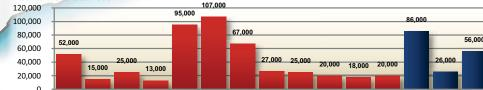
Bu'a

Kism

Juba Hoose

# **All Displacement Since 2009**



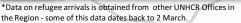


Jan-09 Feb-09 Mar-09 Apr-09 May-09 Jun-09 Jul-09 Aug-09 Sep-09 Oct-09 Nov-09 Dec-09 Jan-10 Feb-10 Mar-10

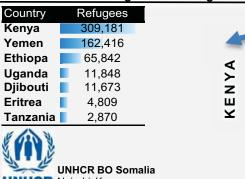


#### **Number of Refugees Fleeing to Other** Countries in 2010





### Total Number of Refugees in the Region



UNHCR Nairobi, Kenya For Further Information Contact: Matthew Smawfield - Operations Data Manager - smawfiel@unhcr.org Roberta Russo - Associate Puplic Information Officer - russo@unhcr.org



YEMEN

Belet Weyne

Shabelle Dhex

Banadir

(Mogadishu)

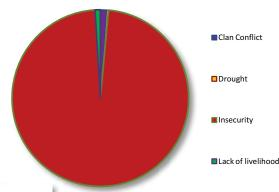
Jown

Marka

**36,000** people have arrived in the Afgooye corridor

Gulf of Aden





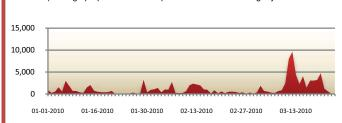
### Dhuusamarreeb

29,700 people were displaced from Dhuusamarreeb due to conflict in January

28,300 people were displaced from Belet Weyne due to conflict in

#### Mogadishu: 100,000 displacements

Over 100,000 people were reported to have been displaced from or within Mogadihsu since 1 January 2010, 67,000 were reported to have left the city, while 32,600 were moved to areas within Mogadishu. A large proportion of the displacment occured over the last few weeks, due to increased fighting between TFG/AMISOM, Al-Shabaab and Hizbul Islam. Over 50,000 displacements were reported since 10 March 2010 (as of 24 Mar). A large proportion of the displaced travelled to the Afgooye corridor.



#### Map Legend

#### **Number of Arriving IDPs**

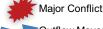


5001 - 10000 10001 - 15000

15001 - 25000 25001 - 35000

35001-40000

No Reported IDP Arrivals



Outflow Movement