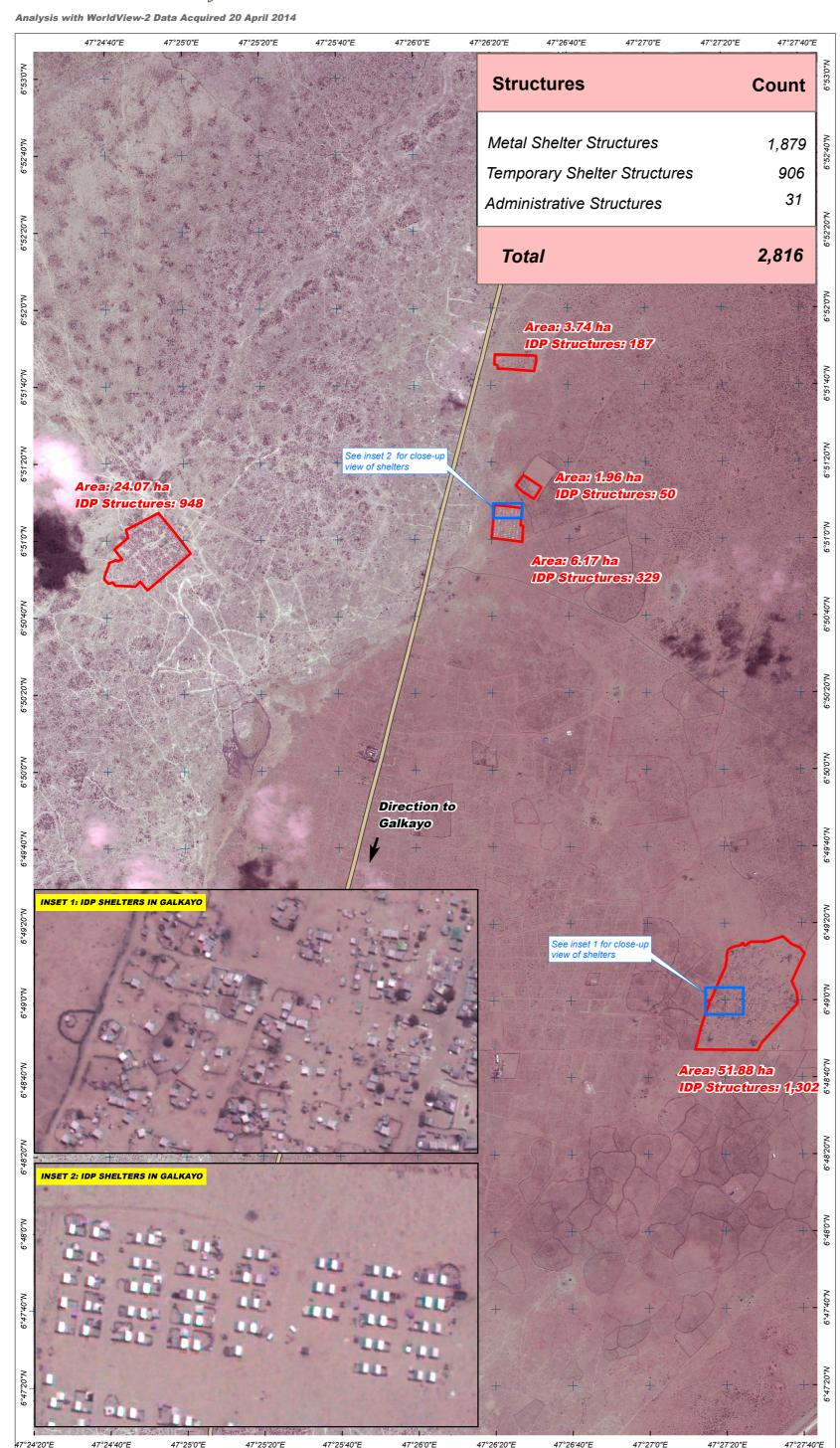
IDP SHELTERS DETECTED, NORTH OF GALKAYO, SOMALIA



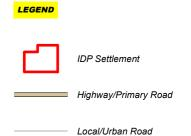
IDP Settlement


Production Date: 27-May-14 Version 1.0





This map illustrates satellite-detected shelters for displaced persons north of Galkayo in Somalia. Using a WorldView-2 image collected on 20 April 2014, UNOSAT located and marked a total of 2,816 new structures (1,879 metal shelters structures, 906 improvised shelters (buuls) and 31 administrative structures) in four camp areas. In addition of the previous analysis, a total of 5,068 IDP structures has been located in and around the town of Galkayo. This is a preliminary analysis & has not yet been validated in the field. Please send ground feedback to UNITAR / UNOSAT.





Imagery Dates: 20 April 2014 Resolution: 50 cm Copyright: DigitalGlobe Source: US Department of State. Humanitarian

Satellite Data (1): WorldView-2

Information Unit, NextView License

Road Data: Google Map Maker / OSM / ESRI Other Data: USGS, UNCS, NASA, NGA Analysis: UNITAR / UNOSAT Production: UNITAR / UNOSAT Analysis conducted with ArcGIS v10.1

Coordinate System: WGS 1984 UTM Zone 38N Projection: Transverse Mercator Datum: WGS 1984 Units: Meter

The depiction and use of boundaries, geographic names and related data shown here are not warranted to be error-free nor do they imply official endorsement or acceptance by the United Nations. UNOSAT is a program of the United Nations Institute for Training and Research (UNITAR), providing satellite imagery and related geographic information. research and analysis to UN humanitarian and development agencies and their implementing

This work by UNITAR/UNOSAT is licensed under a Creative Commons Attribution-NonCommercial-ShareAlike 3.0 Unported License.



24/7 Hotline: +41 76 487 49 www.unitar.org/unosat