CYBER CITY REFUGEE CAMP, IRBID GOVERNORATE, JORDAN

Analysis with WorldView-2 Data Acquired 27 May 2013 and WorldView-1 Data Acquired 13 March 2013

3,594,637

This map illustrates satellite-detected shelters and new construction. Paved and unpaved roads have been set structures in the Cyber City refugee camp in Irbid up and some other tracks or trails define the transportation Governorate, Jordan. As of 27 May 2013 a total of 55 network in the camp area. This is a preliminary analysis & structures were identified in the camp area, and an area of has not yet been validated in the field. Please send ground 20 hectares next to the main camp is under preparation for feedback to UNITAR / UNOSAT.


Refugee Camp

Production Date: 16/07/2013

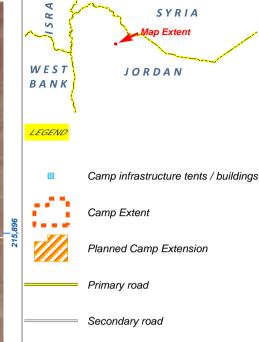
Version 2.0




Activation Number: CE-2013-0604-SYR



214,896





Copyright: Digital Globe Inc, Source: EUSI Satellite Data (2): WorldView-1 Imagery Date: 13 March 2013 Copyright: Digital Globe Inc, Source: EUSI Road Data : Google Map Maker / OSM / ESRI Other Data: USGS, UNCS, NASA, NGA Analysis : UNITAR / UNOSAT Production: UNITAR / UNOSAT Analysis conducted with ArcGIS v10.1

Coordinate System: WGS 1984 UTM Zone 37N Projection: Transverse Mercator Datum: WGS 1984

The depiction and use of boundaries, geographic names and related data shown here are not warranted to be error-free nor do they imply official endorsement or acceptance by the United Nations. UNOSAT is a program of the United Nations Institute for Training and Research (UNITAR), providing satellite imagery and related geographic information, research and analysis to UN humanitarian and development agencies and their implementing partners.

This work by UNITAR/UNOSAT is licensed under a Creative Commons Attribution-NonCommercial-ShareAlike 3.0 Unported License.



24/7 Hotline: +41 76 487 4998 www.unitar.org/unosat