## YEAR END REPORT

# **2018**

UNHCR/SARC distributed non-food items including winter items to the affected population in Tal Refaat on 14 October 2018



## Life Saving and Sustaining Support

For more than eight years now, the sector has been responding to the needs of the displaced, hosting and other affected population inside Syria. In 2018, an estimated 5.4 million people were still in need of non-food items (NFI) support as they continue to suffer the effects of prolonged insecurity and displacement.

Collectively, sector partners continue to provide life-saving and life-sustaining assistance in flexible and targeted approach while adhering to appropriate standards of humanitarian support. In 2018, more than 4.5 million people were reached

#### **Seasonal Support**

Along with the provision of regular NFI support, seasonal support continues with a focus on locations affected by severe weather conditions. In 2018, over 1 million people who are mostly located in Aleppo, and Rural Damascus governorates were served with supplementary items including winter support. Collectively, partners distributed over 2 million supplementary items including winter items most of which are high thermal blankets and winter clothing kit.

Cash and voucher programming also continued

### **Inter-Agency Convoys**

Apart from the sector Humanitarian Programming, the delivery of NFI support to hard-to-reach and besieged communities through inter-agency convoy continued.

In 2018, NFI sector partners reached 297,755 individuals from inside Syria with NFI in 17 hard-to -reach and besieged locations including Nashabiyeh, Dar Al Kabira, Tal Refaat, Talbiseh, Tlul Al-Humur, Duma, Ar-Rastan, Al Houla,

#### **Sector Coordination**

The sector continues to serve as a platform for humanitarian actors who are providing NFI assistance to engage and collectively address the pressing NFI needs of the population. Through its lead agency, UNHCR, the sector ensures at all times an efficient and effective coordination mechanism at all levels. Within the sector, strategic and action-oriented meetings have continued to be held on regular basis. In 2018, partners collectively updated the Strategy Plan which serves as a framework for the operational with NFI assistance. Of this figure, around 2.3 million people were considered adequately served with core and supplementary items.

The NFI response in 2018 also include responses to localized emergencies such as in Afrin, Eastern Ghouta, South-west and North-east. The response targeted the most vulnerable with core and supplementary items including winterization. 4.6 million non-food items (NFI) were distributed. Out of which 1.9 million items were core NFI and remaining 1.9 million items were supplementary items including winter items.

as part of the assistance a shift toward more sustainable solutions that support the resilience and early recovery of affected communities. In 2018, 62,533 persons received cash-based assistance from the sector partners.

The sector has also ensured an adequate and effective contingency planning to respond to sudden and cyclical displacements. Stock and pipeline monitoring have been strengthened to address acute and chronic needs and enable a tailored flexible response.

Harbanifse, Bait Jan, Yalda, Babila, Baiet Saham, Daraa Al Balad, Zamalka, Arbin and Busra Esh-Sham and through 16 inter-agency convoy missions. This was achieved despite the many challenges facing the sector partners including access, lack or delay in securing necessary approvals, as well as the fragile security situation on the ground.

presence of the sector inside Syria. Inter-sector and inter-agency coordination also continue to play a significant role in advancing the agenda of the sector. In terms of field coordination, the sector continues to benefit from the establishment of the Sub-National Working Groups in six (6) governorates. As of this report, a total of 30 partners composed of local and international nongovernment organizations as well as UN agencies have contributed to the overall response of the sector

# KEY FIGURES

Estimated number of people inside Syria who were assisted with both core and supplementary / seasonal items

#### **CORE NFI BENEFICIARIES**




needs were met for  $(\geq 4)$  items



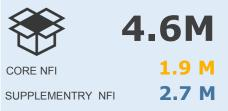
#### SUPPLEMENTARY NFI BENEFICIARIES



assistance needs were met



#### TOTAL NFI DISTRIBUTED



The NFI Year-End Report is an annual publication of the NFI Sector of Syria Hub which is led by the United Nations High Commissioner for Refugees. This publication aims to provide an overview of humanitarian response of the sector inside Syria for the year. All information presented in this publication are from all NFI sector members with operational presence inside Syria For more information, please contact the sector.





## **Information Management**

The sector continues to ensure to operate in an evidence-manner by maintaining an effective information management systems. In 2018, the IM Strategy Plan was developed and implemented in close coordination with partners' reporting / IM focal points. IM Support Group that serves as a dedicated venue to address data management issues continue to address related issues, in addition, to enhance the IM capacity of the sector partners, a dedicated time slot was reserved for tips & tricks session in the IM support group meeting. Along with monthly sector publications, Interactive dashboards for shelter and NFI sectors are updated on monthly basis which provide partners with a detailed view of their respective responses at the community level. Capacity building effort to improve the understanding of sector partners on information management is also among the highlights of the year. A total of 25 reporting / IM focal points were trained on Humanitarian Information Management in August.

CRISIS BACKGROUND: The crisis in Syrian Arab Republic that started in March 2011 has transformed into a complex emergency that has displaced around 6.4 million people in various parts of the country. As per the 2018 Humanitarian Needs Overview, around 13.1 million people are in need of humanitarian assistance of which around 5.4 million people are in need of NFI support and other multi-sectorial assistance as they continue to struggle in an unsafe and uncertain environment. The degree of resilience and positive coping mechanism of the affected population have gradually reduced due to the protracted nature of the hostilities. Purchasing power and the ability to provide for their basic household needs have decreased due to economic recession that left many people unemployed and the prospect of accessing essential household items has also declined due to limited access in some areas.

## **Challenges and Gaps**

While efforts were made to address the pressing NFI needs of the most vulnerable population, there are still challenges and gaps that remain to be addressed.

Based on last year NFI Post Distribution Monitoring report, a limited number of NFIs, poor NFI quality including distribution of damaged items (i.e. broken solar lamps, or wet mattresses), and unorganized distribution are the top distribution issues that beneficiaries confronted with. Other distribution challenges include reported

unequal distribution, delayed distribution of seasonal items, far distribution point, and nonadherence to minimum standards of distribution point.

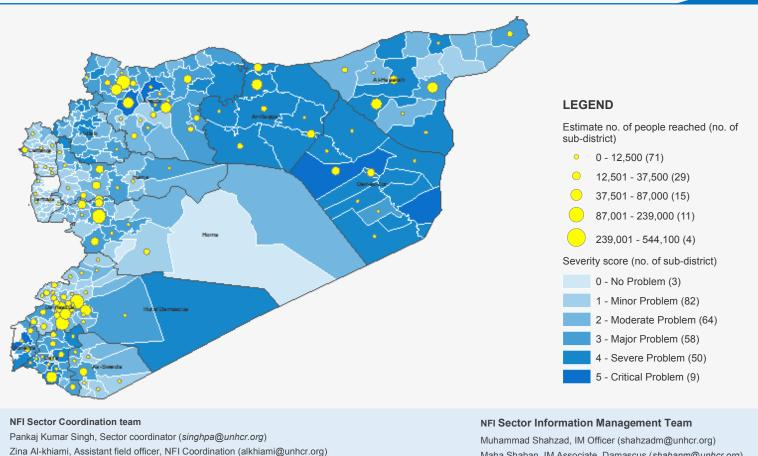
On the other hand access and safety are still the key challenges in some parts of the country as well as partner capacity and heavy processes along with funding constraints.

The lack of actual data on distribution recipients prevents the sector to better measure the actual reached and served beneficiaries. Lack of income

-generating activities to provide the necessary financial means continues to hamper access to basic household items among the most vulnerable population in need.

In addition to the limited participation of sector members affects coordination. Opportunities for systematic field-based data collection remain very limited due to access or authorization restrictions, resulting in incomplete needs analysis in some areas

### **NFI Response Map**

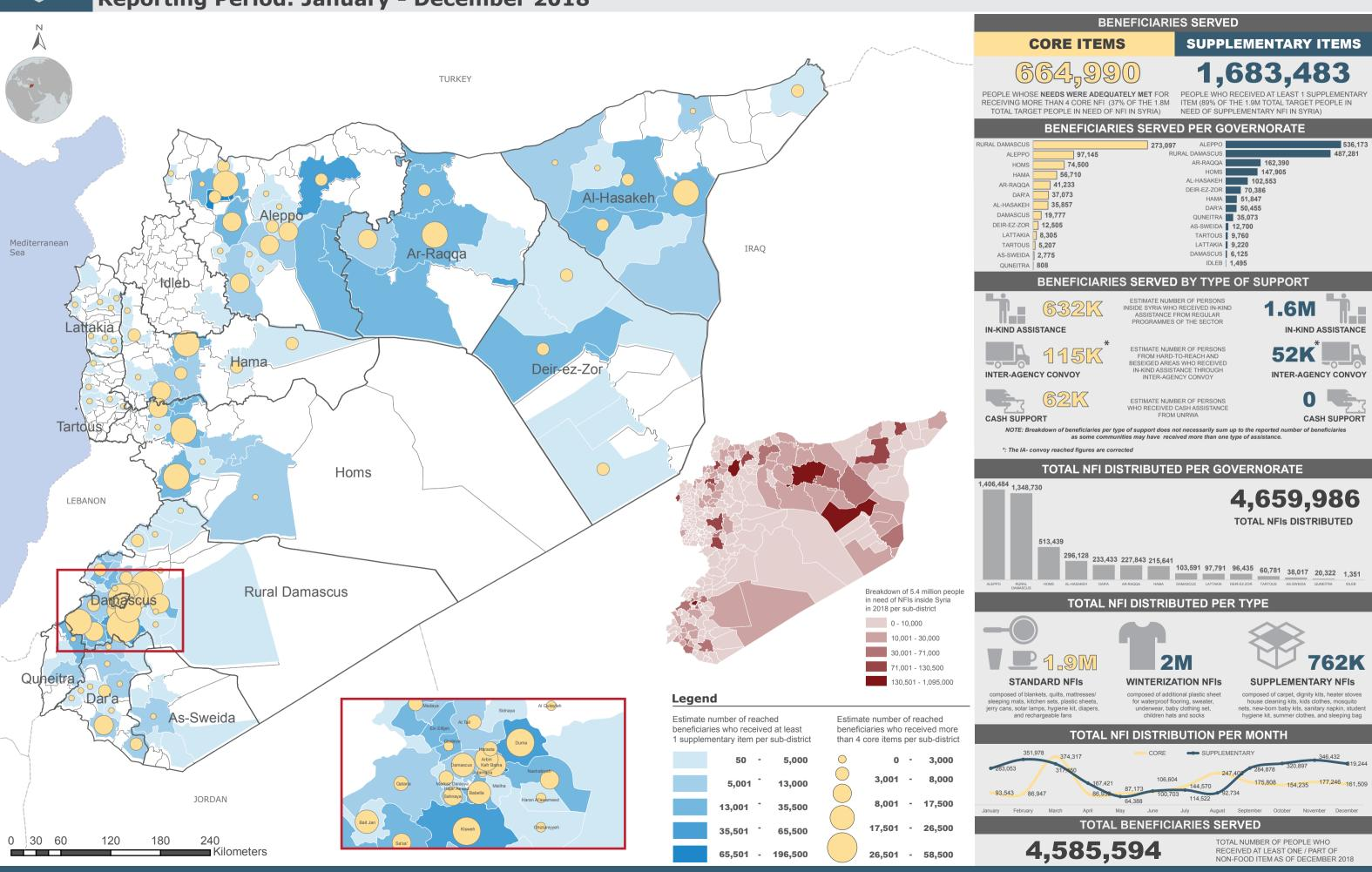


Non-Food Items Sector

Maha Shaban, IM Associate, Damascus (shabanm@unhcr.org)

# **SYRIA: NFI RESPONSE**

**Reporting Period: January - December 2018** 

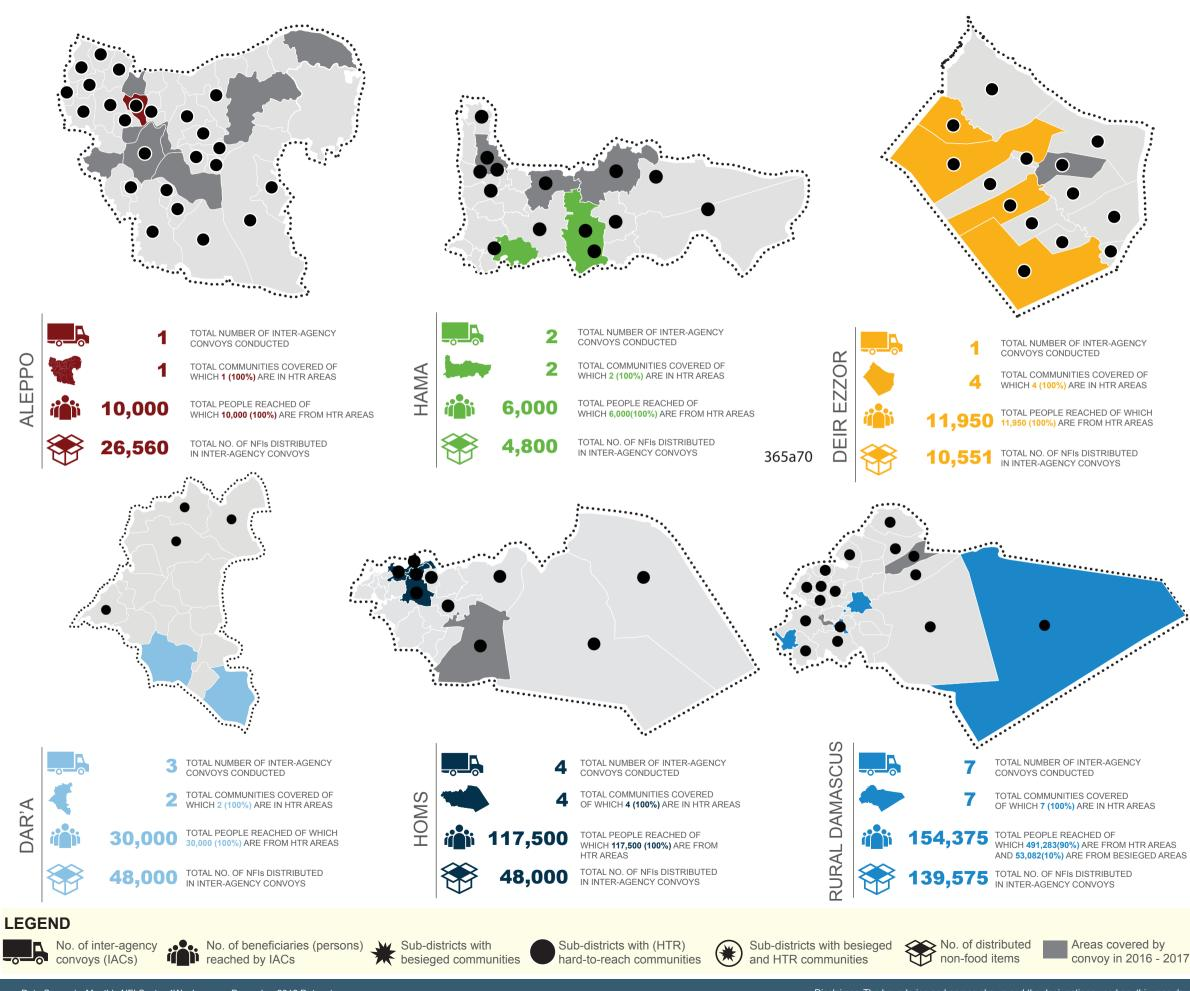




Disclaimer: The boundaries and names shown and the designations used on this map do not imply official endorsement or acceptance by the United Nations. Humanitarian reach to sub-district does not imply full geographic coverage of all the needs in the sub-district. Information visualized on this map is not to be considered complete

**SYRIA: INTER-AGENCY CONVOY** 

## **Reporting Period: January - December 2018**



Data Source/s: Monthly NFI Sector 4W, January - December 2018 Datasets List of Hard-to-Reach and Besieged Areas (OCHA, September 2018)

Creation Date: 03 February 2019

Feedback: syrdanfi@unhcr.org

sub-district does not imply full geographic coverage of all the needs in the sub-district. Information visualized on this map is not to be considered complete



#### **SUMMARY**



# 18

TOTAL NUMBER OF INTER-AGENCY CONVOYS



## 20

TOTAL COMMUNITIES COVERED OF WHICH 20 (100%) FROM HTR AREAS



## • 329,825

TOTAL PEOPLE REACHED OF WHICH 329,825 (100%) FROM HTR AREAS AREAS



# >277,486

TOTAL NO. OF NFIS DISTRIBUTED / VOUCHER IN INTER-AGENCY CONVOYS

NAME OF BESIEGED AND HTR COMMUNITIES COVERED BY INTER-AGENCY CONVOY (2018)

GOVERNORATE	TOTAL HTR AND BESIEGED COMMUNITIES		REACHED HTR AND BESIEGED COMMUNITIES	
ALEPPO	•	535	•	1
DAR'A	•	29	•	2
DEIR EZZOR	•	136	•	4
HAMA	٠	106	•	2
HOMS	٠	62	•	4
RURAL DAMASCUS	*	41 23	•	7 0

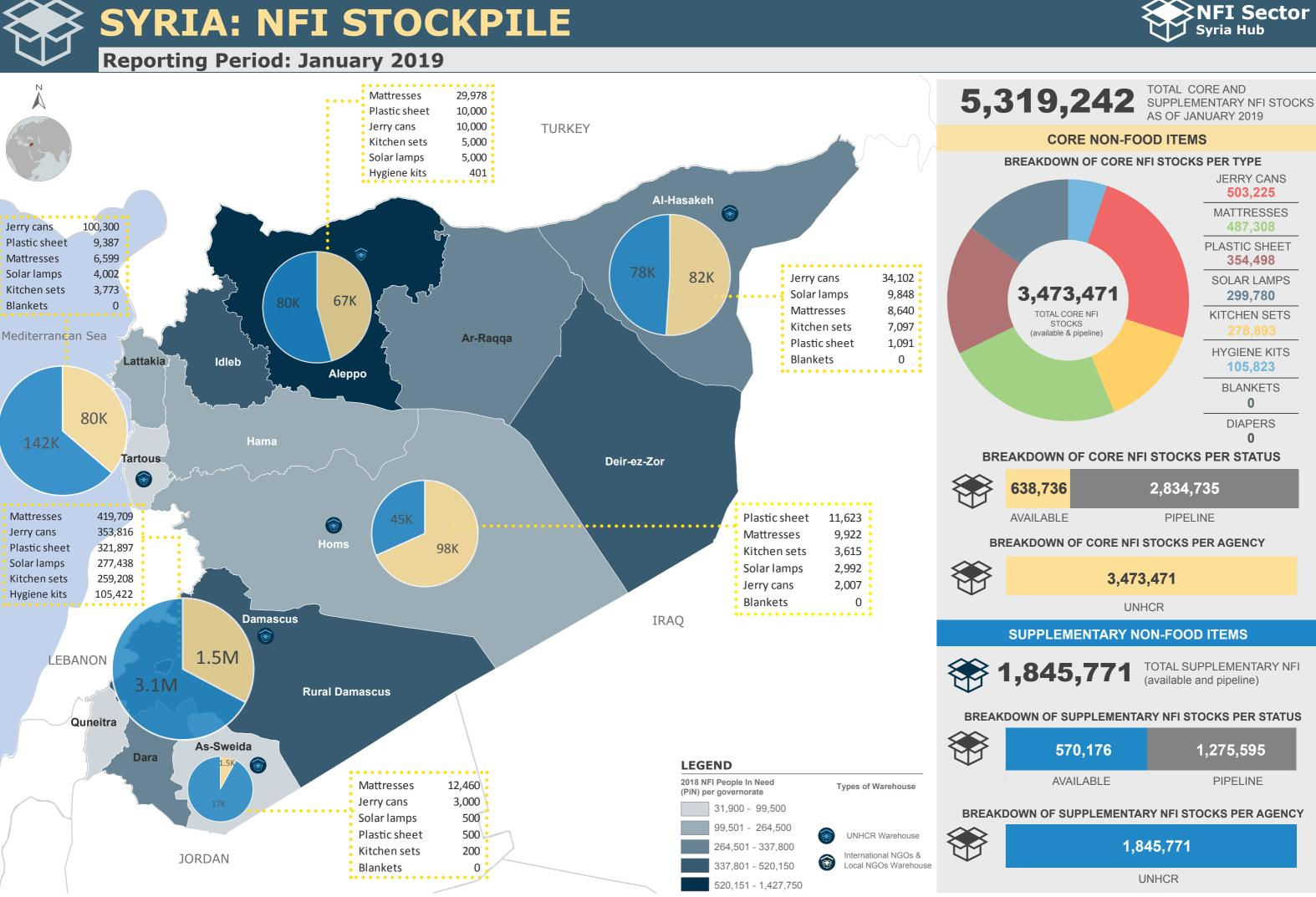
#### FOOTNOTE/S:

A. Clarification: The changed of all the figures on this infographic is due to change in calculation of the IA-Convoy beneficiaries reported by NFI sector partners.

B. The information presented here only shows UNHCR, and UNICE reports.

C. One convoy is counted as one completed trip in each day.

Disclaimer: The boundaries and names shown and the designations used on this map do not imply official endorsement or acceptance by the United Nations. Humanitarian reach to



Data Sources: NFI Stockpile as of January 2019, NFI PiN (HNO 2018)

Disclaimer: The boundaries and names shown and the designations used on this map do not imply official endorsement or acceptance by the United Nations. Humanitarian reach to sub-district does not imply full geographic coverage of all the needs in the sub-district. Information visualized on this map is not to be considered complete