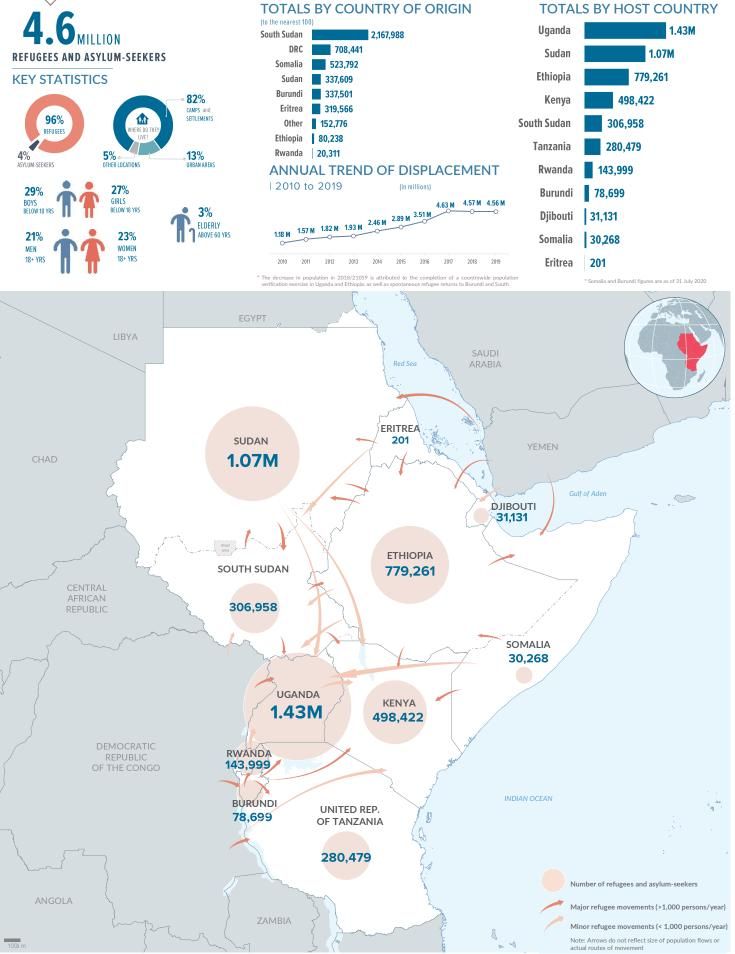
as of 31 August 2020

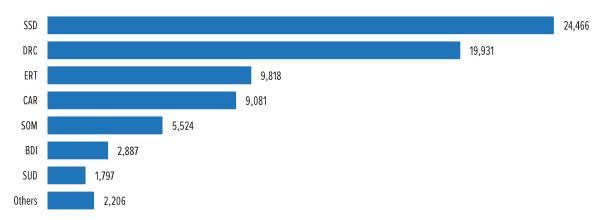


The boundaries and names shown and the designations used on this map do not imply official endorsement or acceptance by the United Nations. Final boundaries between the Republic of Sudan and the Republic of Sudan and Somalia and Ethiopia has not yet been determined.

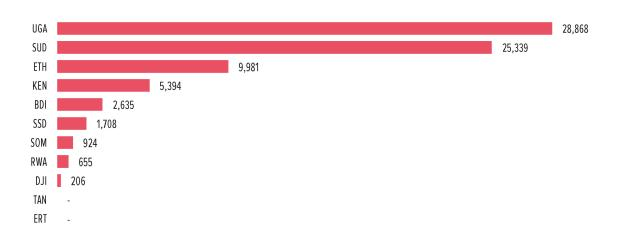
Creation date: 26 Sep 2020 or Sources: Geographic data: UNCS. Population statistics: UNHCR Monthly Statistical Reports 31 August 2020 or latest available. Statistics should be considered provisional and subject to change.

Author: UNHCR Regional Bureau f
East and Horn of Africa, and the Great Lakes Feedback: kenrsgis@unhcr.org

New arrivals in the EHAGL region by CoO $\!\mid$ August



New arrivals by CoA | August



New arrival totals by month

