UN-Habitat City & Neighbourhood Profiles

Information Management WG 27 Apr 2016




Why Urban Analysis?

- To highlight unmet urban needs
- To add spatiality to understanding of vulnerabilities
- To foster responses that are integrated [cross-sectoral, cross-cohort] around given areas
- To understand data collection/management in urban settings

SPACE People **Population Density** Governance **Demographics Vulnerability** Local authorities **Functionality Public institutions Civil Society Organizations** Services & Economy **Economy and Markets Employment Basic services** Social services **Basic Urban Services Housing and Shelter**

What is a Profile?

- Holistic & multi-sectoral description & <u>analysis of defined areas</u>
- Assesses <u>urban capacity</u> to respond to stresses of refugee crisis



What is a Profile?

- Holistic & multi-sectoral description & analysis of defined areas
- Assesses <u>urban capacity</u> to respond to stresses of refugee crisis

City Profile

- + Generates implications for mainstream planning & infra policy
 - Metropolitan scale
 - Strategic level
 - Orientated to continuous analysis
 - Desk-based
 - Timeframe 3 months

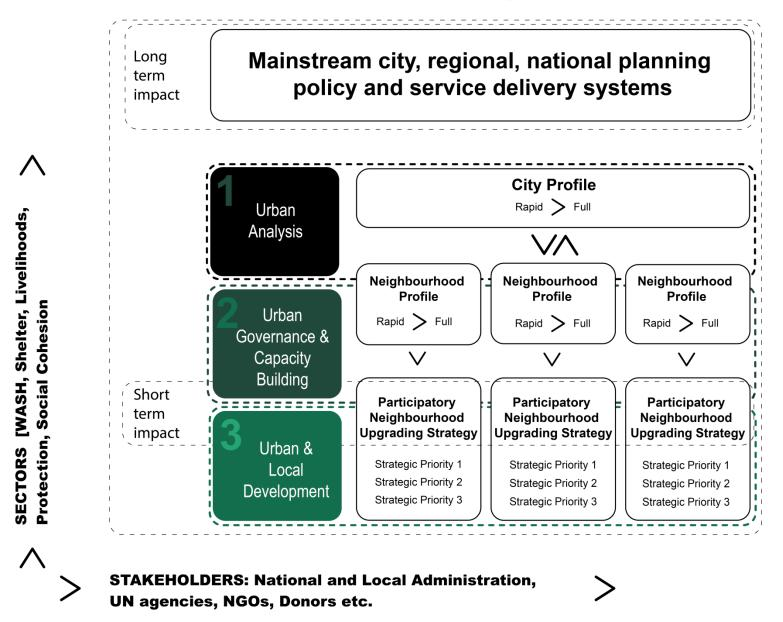
Neighbourhood Profile

 + Underpins identification of local priorities for upgrading

- N'hood / sub-n'hood scale
- Local level
- Orientated to action
- Field-based
- Timeframe 2 months
 - + 1 month for Neighbourhood
 Upgrading Strategy



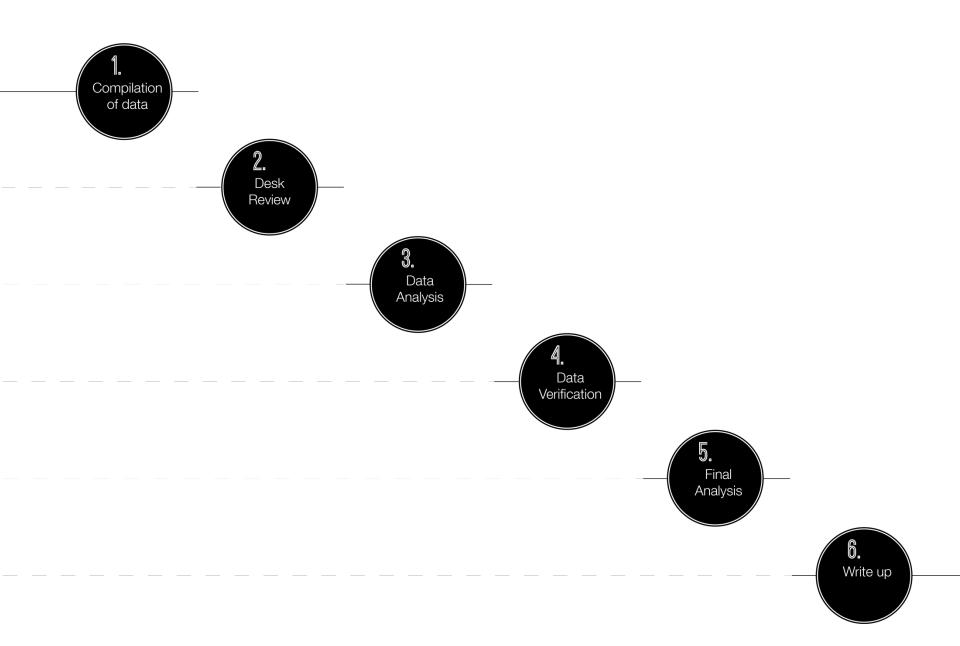
Urban Crisis Response and building Urban Resilience




Profile Audiences & Uses

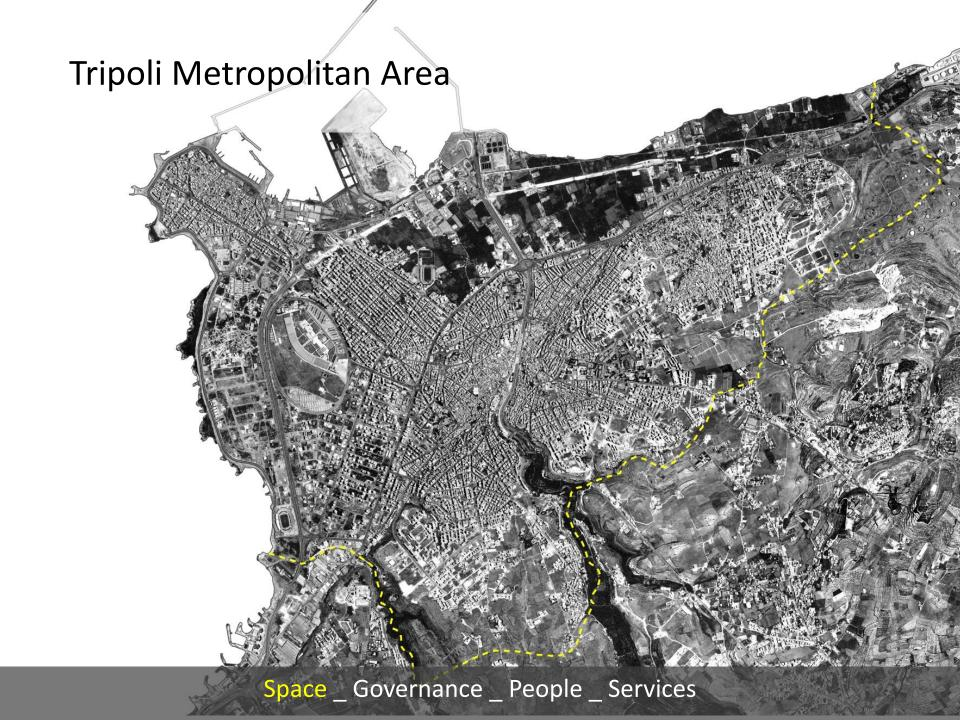
- UN Agencies
- NGOs
- Donors
- Ministries & other public administration
- Municipalities / Union
- Academic Institutions
- Private Sector
- Communities

Methodological steps

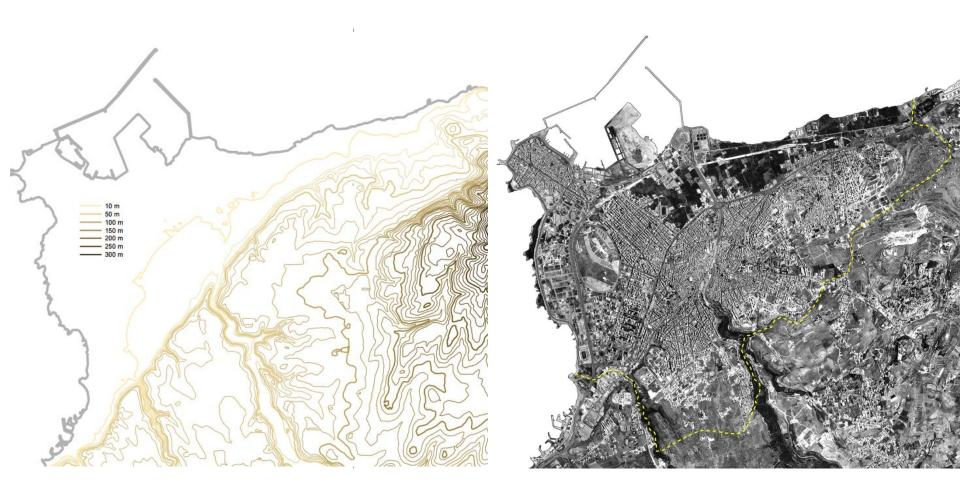


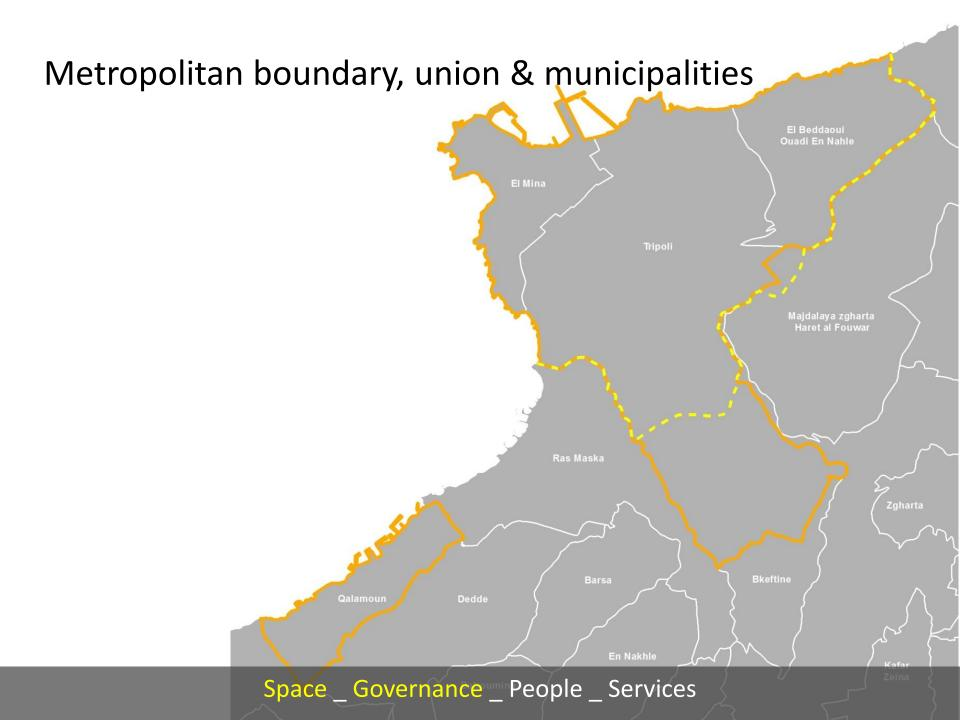


Space & Governance

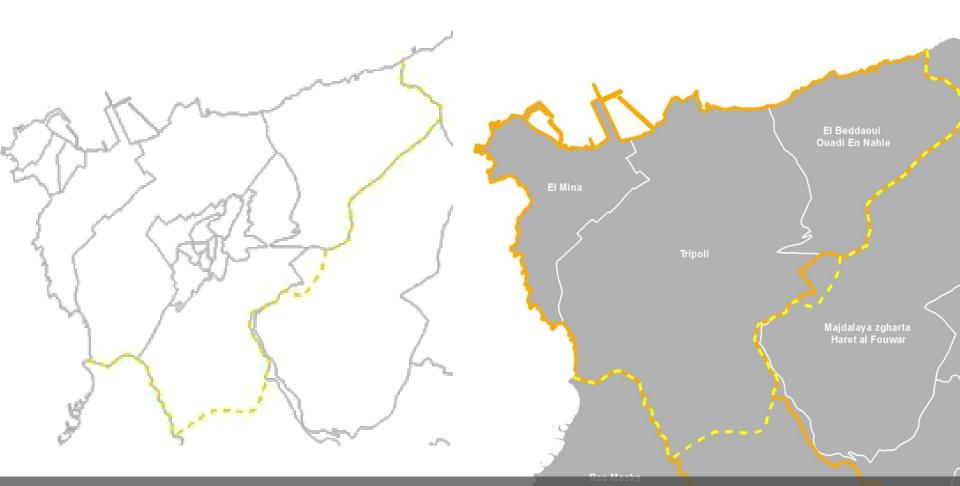


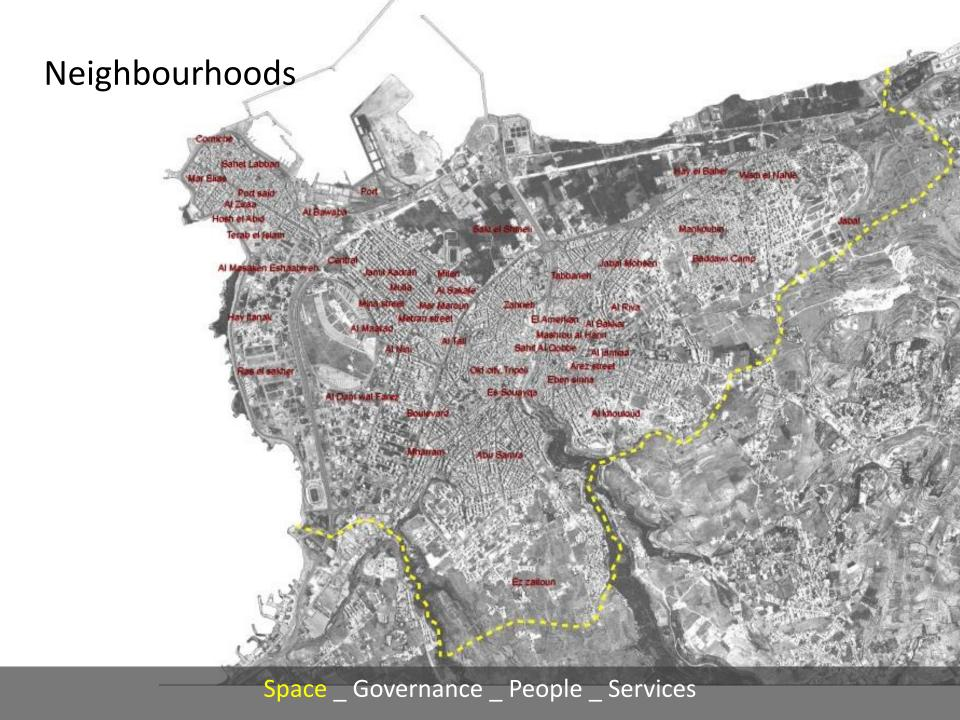
Tripoli Metropolitan Area

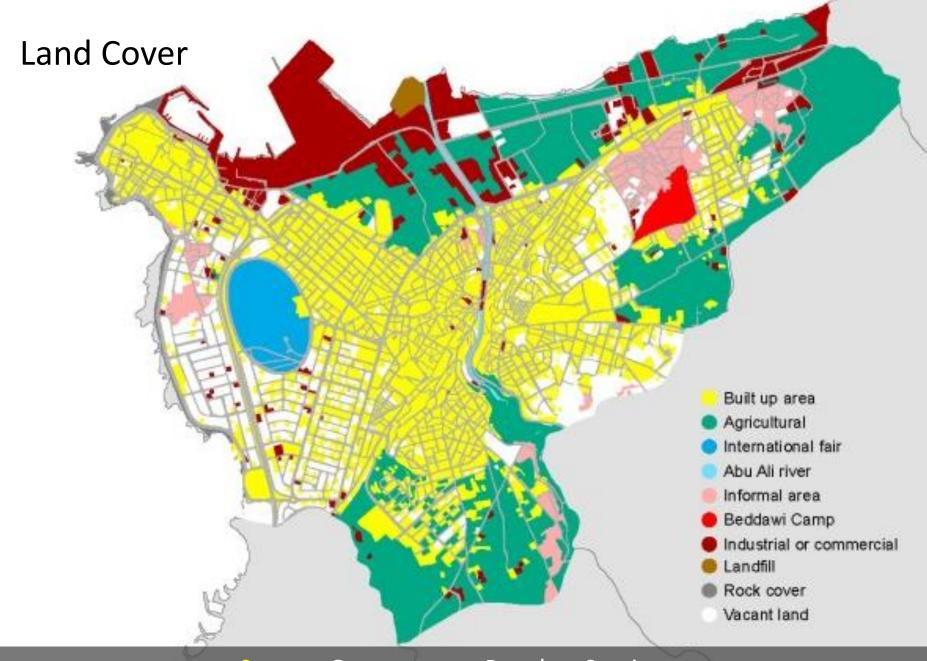




Metropolitan boundary & cadastres





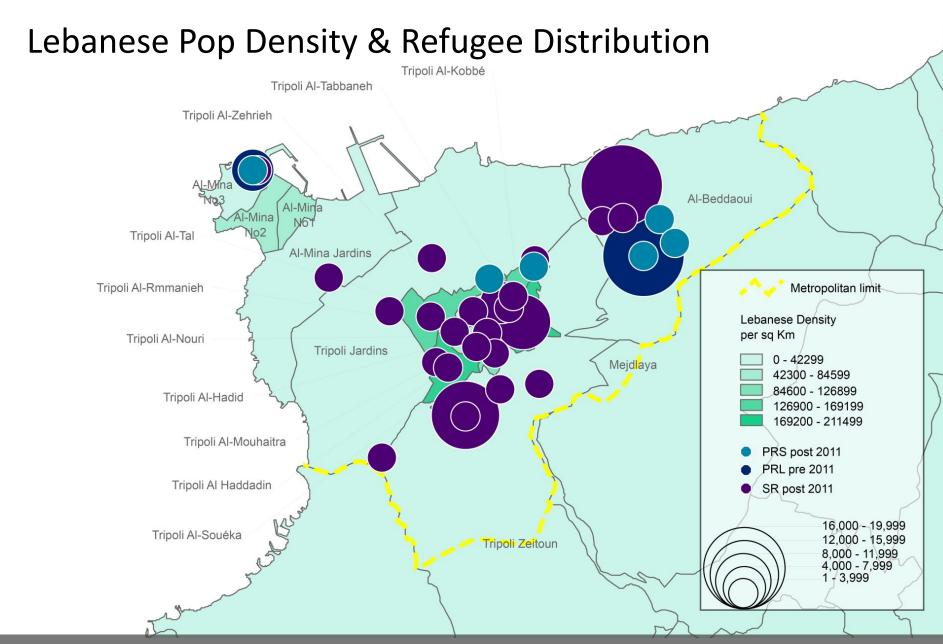


People

Population Calculations

— :		•
l rı	od	П

Source	Pop Group	Pon Sub group	Number	
	Pop Group	Pop Sub-group	Sub-total	Total
UNDP [Adopted by all aid agencies]	Lebanese 1997			287,531
Al Fayhaa Union of Municipilaties	All Residents 2015			365,381
UN-Habitat	Lebanese 2014		417,657	
		Syrian Refugees	68,334	
		PRL	30,335	
		PRS	3,867	
		Total Refugees	102,536	
				520,193



Economy, Services, Infrastructure

- Economy
 - General economy; socio-economy
 - Livelihoods
- Basic Urban Services
 - Housing, shelter & tenure
 - Water
 - Energy
 - Drainage
 - Electricity
 - Sewage & Wastewater
 - Solid Waste
- Social Services
 - Health
 - Education
 - Social Stability
 - Food Security
 - Protection

Economy, Services, Infrastructure

- Economy
 - General economy; socio-economy
 - Livelihoods
- Basic Urban Services
 - Housing, shelter & tenure
 - Water
 - Energy
 - Drainage
 - Electricity
 - Sewage & Wastewater
 - Solid Waste
- Social Services
 - Health
 - Education
 - Social Stability
 - Food Security
 - Protection

Structure

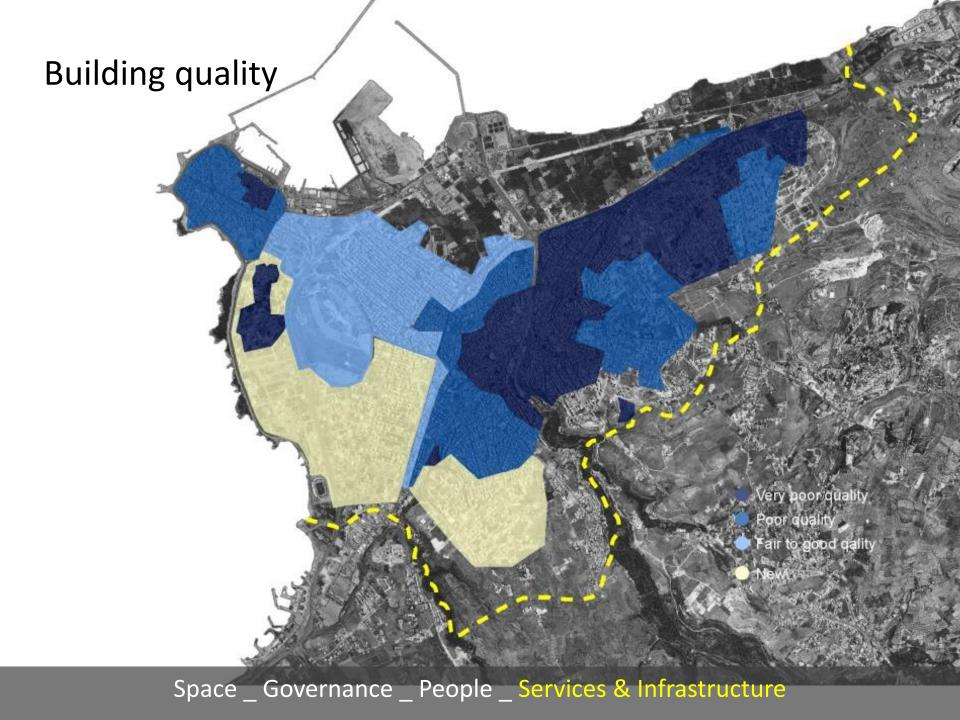
- 1. Services & providers
- 2. Needs
- 3. Activities reported
- 4. Challenges

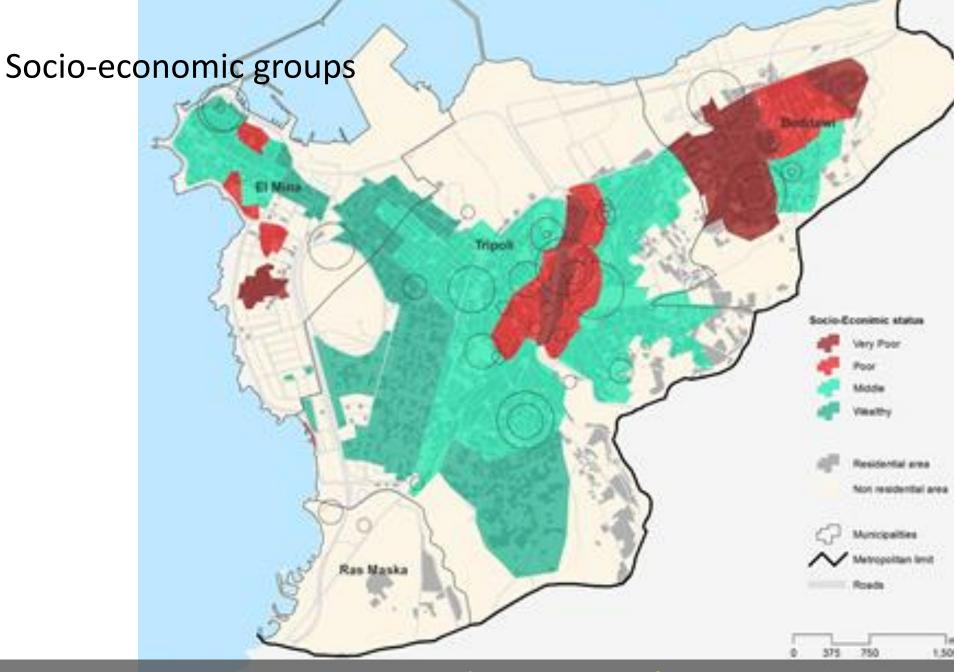
Economy, Services, Infrastructure

- Economy
 - General economy; socio-economy
 - Livelihoods
- Basic Urban Services
 - Housing, shelter & tenure
 - Water
 - Energy
 - Drainage
 - Electricity
 - Sewage & Wastewater
 - Solid Waste
- Social Services
 - Health
 - Education
 - Social Stability
 - Food Security
 - Protection

Structure

- 1. Services & providers
- 2. Needs
- 3. Activities reported
- 4. Challenges





Space _ Governance _ People _ Services & Infrastructure

Activity Info – Shelter 2015

Bow Labels Individuals	Beddaoni 1968	Mina N 1	Trablous El-Haddadine, El- Hadid, El-Mharta	Trablous et Tabbaneh	Trablous Et-Tell	Trablous Ez-Zahrieh	Trablous Ez-Zeitoun	Grand Total
□ Rehab of unoccupied shelter	235	20	20	233	3	10	36	271
AffLeb - # of individuals benefitted from rehabilitations of unoccupied unfinished houses	233						0	2
DisSyr - # of individuals benefitted from rehabilitations of unoccupied unfinished houses	183						36	219
LebRet - # of individuals benefitted from rehabilitations of unoccupied unfinished houses	0						30	0
PRS - # of individuals benefitted from rehabilitations of unoccupied unfinished houses							0	50
□ Rehab unoccupied structures into CC								0
DisSyr - # of individuals benefitted from unoccupied Collective Center rehabilitation	0							0
☐ Rehabilitation of occupied shelter		20	20	8	5	10		947
AffLeb - # of individuals benefitted from rehabilitation of occupied unfinished houses/shelter units	137		0	0		0		137
DisSyr - # of individuals benefitted from rehabilitation of occupied unfinished houses/shelter units	625		20	8		10		663
LebRet - # of individuals benefitted from rehabilitation of occupied unfinished houses/shelter units	0	20	0	0	5	0		25
PRL - # of individuals benefitted from rehabilitation of occupied unfinished houses/shelter units	122		0	0		0		122
PRS - # of individuals benefitted from rehabilitation of occupied unfinished houses/shelter units	0		0	0		0		0
☐ Site/infrastruct. improvement- informal gatherings				225				225
PRL - # of individuals benefitted from Site or infrastructure improvement of informal gatherings and informal urban areas				25				25
PRS - # of individuals benefitted from Site or infrastructure improvement of informal gatherings and informal urban areas				200				200
□ Weatherproofing IS							0	0
LebRet - # of individuals benefitted from weatherproofing of Informal Settlements							0	0
☐ Weatherproofing of substandard buildings								849
AffLeb - # of individuals benefitted from weatherproofing of substandard buildings (unfinished houses, garages worksites etc.)	75							75
DisSyr - # of individuals benefitted from weatherproofing of substandard buildings (unfinished houses, garages worksites etc.)	768							768
PRL - # of individuals benefitted from weatherproofing of substandard buildings (unfinished houses, garages worksites etc.)	6							6
Grand Total	1968	20	20	233	5	10	36	2292

Education

Covers

- Public Schools
- Free private schools
- UNWRA schools
- [Private schools]

Data approach

- Literature review
- UNHCR & UNICEF Education Focal Points [Tripoli]
- Phone survey data gap-filling
 - Physical capacity
 - Registered students
 - Syrian presence?
 - Shifts?
 - Curriculum (Leb / ALP)
- Verification with Focal Points

w Labels	Beddaoui	Mina Jardin	Mina N 1	Trablous et Tabbaneh	Trablous Et-Tell	Trablous Ez-Zahrieh	Trablous Ez-Zeitoun	Grand Total
□ children	1392	7	46	38	7	8	40	1538
☐ Activity 1.2.1 Covering public school 1st shift	926	7			7	8	40	988
AffLeb - # of children enrolled in 1st shift	18	7					40	65
LebRet - # of children enrolled in 1st shift	0							0
PRL - # of children enrolled in 1st shift	0							0
PRS - # of children enrolled in 1st shift	908				7	8		923
☐ Activity 1.2.2 Covering public school 2nd shift	216							216
PRL - # of children enrolled in 2nd shift	0							0
PRS - # of children enrolled in 2nd shift	216							216
☐ Activity 1.5.2 Community ECE	250		46	38				334
AffLeb - # of children enrolled in community based ECE	56		46	24				126
DisSyr - # of children enrolled in community based ECE	67		0	14				81
LebRet - # of children enrolled in community based ECE	0		0	0				0
OthPop - # of children enrolled in community based ECE	0		0	0				0
PRL - # of children enrolled in community based ECE	74		0	0				74
PRS - # of children enrolled in community based ECE	53		0	0				53
□ individuals	469		230				15	714
☐ Activity 1.9.2 Training for Youth	469		230				15	714
# of adolescents accessing training	469		230				15	714
Grand Total	1861	7	276	38	7	8	55	2252

Neighbourhood Profiles

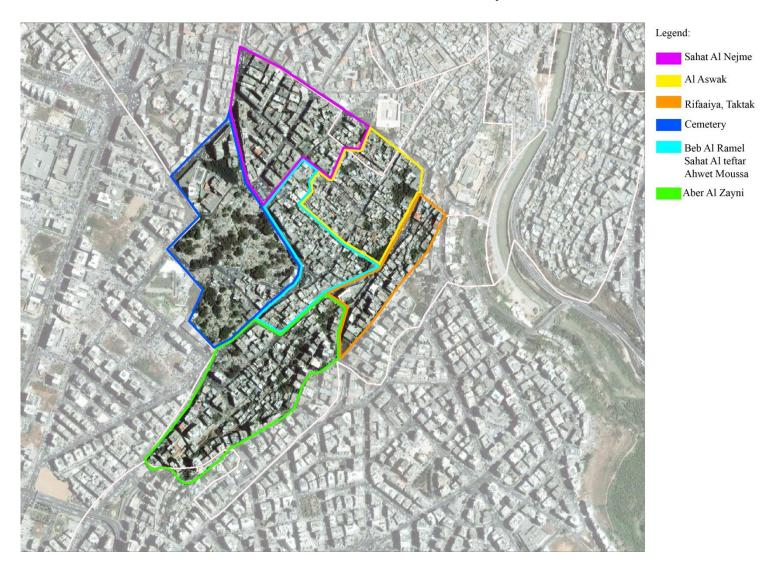
Neighbourhood Selection Methodology

- 1. Formulate comprehensive list of neighbourhoods
- 2. Populate neighbourhoods with cadastre data as far as possible
- 3. Supplement cadastre data with data gathered from field
- 4. Complete Selection Criteria Table in collaboration with municipalities/union
- 5. Jointly select neighbourhood based on
 - UN-Habitat City Profile findings
 - Selection Criteria Table
- 6. Verify boundary of selected neighbourhood

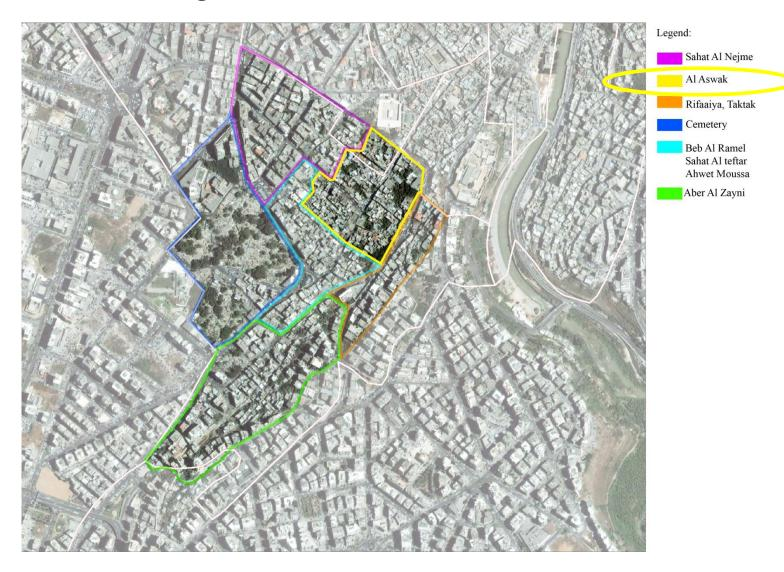
Selection Criteria Table

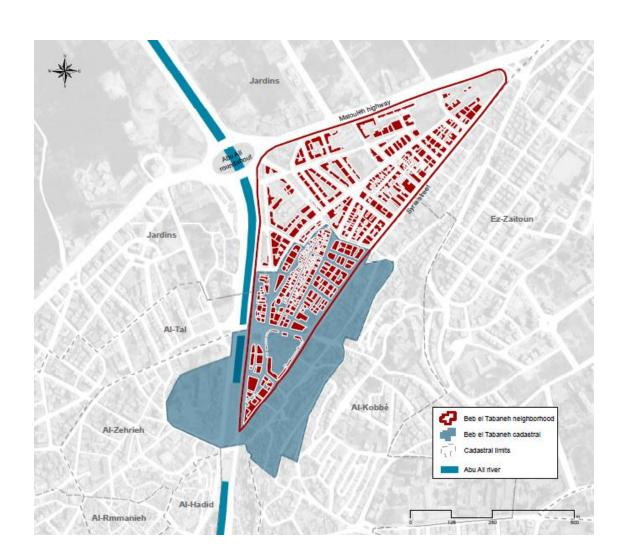
- 1 Vulnerability Lebanese <\$4/day; Refugees (all nationalities)
- 2 Syrian Refugee Presence
- 3 Access to Services & Infrastructure
- 4 Socio-economic competition / tension
- 5 Security Access to field

Al Haddadine Cadastre, Tripoli



Al Aswak Neighbourhood, Al Haddadine Cadastre





Bourj Hammoud - Storm + Wastewater Network Crossovers

