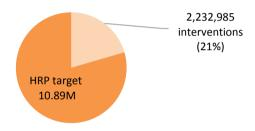
WHOLE OF SYRIA PROTECTION SECTOR RESPONSE (as of 31 May 2016)



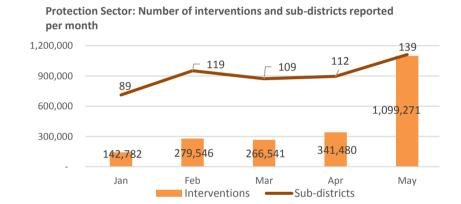
This analysis provides a snapshot of the protection sector response as a whole, including information on geographical coverage and progress against 2016 HRP targets based on 4W reporting. As of May 2016 the Whole of Syria Protection sector, including Child Protection, GBV and Mine Action, has provided over 2.2 million protection interventions across Syria. Almost half (1m) of those were reported in May 2016 alone, reflecting the work conducted by child protection actors on mine risk education.

The protection sector partners have reached 12 of the 18 besieged locations in 2016, with four of these reached for the first time in May 2016. In May 2016, partners reached 53 new hard to reach locations and 24 new sub-districts. The majority of new sub-districts reached were in Rural Damascus, three new sub-districts were reached in Deir Ez-Zor. 87% of all protection interventions have occurred in locations ranked as severity 4 and 5 in the 2016 Humanitarian Needs Overview. 72% of the protection response has occurred in the four Governorates of Rural Damascus, Damascus, Aleppo and Idleb, with over 600,000 reached in Rural Damascus alone.

Overall reach – Number of interventions vs. HRP target



- New interventions: 1,099,271 interventions were reported in May
- Besieged locations: Four new besieged areas were reached with protection interventions for the first time in May 2016. Az-Zabadani, Harasta, Madamiyet Elsham, and Madaya/ Bqine.
 - 12 of the current 18 besieged locations have been reached in 2016 (Arbin, Az-Zabadani, Darayya, Duma, Ein Terma, Hammura, Harasta, Jisrein, Kafr Batna. Madamiyet Elsham, Madaya/Bqine and Saqba) with a total of 23,594 interventions.
- Hard to Reach locations: 53 hard to reach locations received assistance from protection partners for the first time in May 2016. Overall, 211,919 interventions were carried out all communities out of 2,873 communities in areas categorised as HTR in 2016.
- 50 organisations have reported into the protection sector 4W in 2016, with 95 organisations implementing protection activities in Syria.



Partners responded in 24 new sub-districts in May 2016, listed below.

Governorate	Sub-district	Governorate	Sub-district
Ar-Raqqa	Tell Abiad	Rural Damascus	Ein Elfijeh
As-Sweida	Mazra'a	Rural Damascus	Esal El-Ward
As-Sweida	Salkhad	Rural Damascus	Haran Al'awameed
Dar'a	Jizeh	Rural Damascus	Jirud
Dar'a	Sheikh Miskine	Rural Damascus	Madaya
Deir-ez-Zor	Basira	Rural Damascus	Maliha
Deir-ez-Zor	Kisreh	Rural Damascus	Ma'loula
Deir-ez-Zor	Sur	Rural Damascus	Nashabiyeh
Idleb	Sarmin	Rural Damascus	Raheiba
Quneitra	Fiq	Rural Damascus	Rankus
Rural Damascus	Az-Zabdani	Rural Damascus	Sarghaya
Rural Damascus	Dhameer	Rural Damascus	Sa'sa'



Protection Sector Response vis-à-vis 2016 severity ranking

HNO Severity ranking	% of protection sector response in May 2016	% of protection sector response in 2016	No. of Sub-Districts with protection sector response	No. of Sub-Districts with no protection sector response
5	51%	41%	34	14
4	39%	46%	84	48
3	9%	11%	38	21
2	1%	1%	14	13
Not ranked due to insufficient data	0%	0.2%	2	4

Protection Sector coverage (interventions) by Governorate

		Child			
Governorate	Protection	Protection	GBV	Mine Action	Total
Aleppo	114,291	142,790	23,811	53,425	334,317
Al-Hasakeh	8,745	8,868	11,251		28,864
Ar-Raqqa			359		359
As-Sweida	7,749	6,697	13,798		28,244
Damascus	70,384	38,774	28,475	240,362	377,995
Dar'a	11,942	26,422	7,390		45,754
Deir-ez-Zor			99		99
Hama	35,831	56,471	11,248		103,550
Homs	59,564	77,640	46,056	1,810	185,070
Idleb	169,124	77,641	25,260	24,734	296,759
Lattakia	10,616	42,982	11,035		64,633
Quneitra	260	953			1,213
Rural Damascus	61,655	104,863	50,335	396,091	612,944
Tartous	71,296	49,698	32,147		153,141
Outside Syria (Trainings					
for partners)		4	21	18	43
Total	621,457	633,803	261,285	716,440	2,232,985

WHOLE OF SYRIA PROTECTION SECTOR RESPONSE (as of 31 May 2016)



Protection Sector Reach by HRP indicator per Governorate

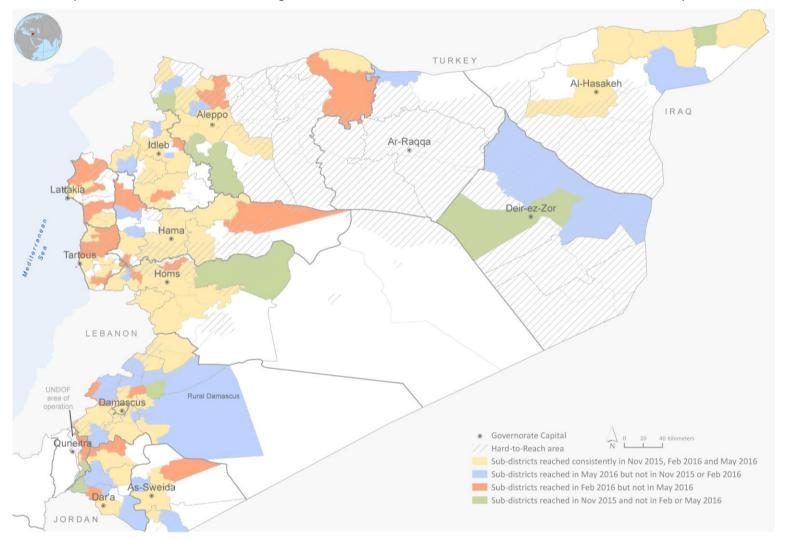
Area of Responsibility	Indicator	Governorates														
		Aleppo	Al- Hasakeh	As- Sweida	Damascus	Dar'a	Deir- ez- Zor	Hama	Homs	Idleb	Lattakia	Quneitra	Rural Damascus	Tartous	Trainings outside Syria	Total
Protection	Indicator 1.2.1) # of girls, boys, women and men benefiting from protection interventions (including community based protection interventions, case management and referral mechanisms)	44,443	1,306	2,243	40,643	664	-	2,158	23,371	19,719	4,818	- Quinciaru	3,744	1,869	-	144,978
	Indicator 1.2.3) # of girls, boys, women and men reached with risk mitigation programming (including community safety and protection, awareness raising, risk education etc)	74,759	6,819	5,366	29,547	11,278	-	34,500	37,865	149,463	5,815	10	59,323	69,891	_	484,636
Child Protection	Indicator 3.1.1) # of girls, boys, women and men participating in structured and sustained child protection and psychosocial support programmes, including parenting programmes	87,737	961	768	15,644	13,055	_	41,298	32,448	54,215	16,412	446	58,356	7,353	-	328,693
	Indicator 3.1.2) # of individuals reached with awareness raising initiatives on child protection issues (age and sex disaggregated, to extent possible)	46,191	7,856	5,907	19,150	10,902	-	13,777	29,638	12,166	22,440	412	42,281	14,697	-	225,417
	Indicator 3.2.1) # of girls and boys who are survivors or at risk receiving specialist child protection services (case management)	2,148	14	-	327	-	_	106	398	6,313	96	-	388	228	-	10,018
	Indicator 3.3.1) # of frontline child protection workers and volunteers trained in line with the child protection minimum standards (women/men)	658	4	_	893	30	_	171	73	1,300	-	-	523	5	8	3,665
GBV	Indicator 4.3.1) # of humanitarian actors trained on GBV (includes all trainings: CMR, MISP, SOPs, GBV, IASC etc.)	210	60	-	655	24	99	2	315	355	15	-	6	2	21	1,764
Mine Action	Indicator 5.2.1) # Beneficiaries who received Risk Education	53,416	-	-	240,282	-	-	-	1,780	24,720	-	-	396,076	-	-	716,274
	Indicator 5.3.1) # people trained on EOD clearance and risk education	9	-	-	-	-	-	-	-	-	-	-	-	-	-	9

WHOLE OF SYRIA PROTECTION SECTOR RESPONSE (as of 31 May 2016)



Comparative analysis of Protection sector's reach for last six months

The map below shows changes in reach in Nov 2015 (6 months ago), Feb 2016 (3 months ago) and in the current reporting month, May 2016. Since Nov 2015, in the last 6 months, Protection sector's reach has expanded to 52 more sub-districts, though 17 sub-districts that were reached in Nov 2015 were not reached in May 2016.



Disclaimer: The boundaries and names shown and the designations used on this map do not imply official endorsement. Information visualized on this map is not to be considered complete.

-----END OF DOCUMENT-----